BH2017/01665



Application Description

Planning permission granted for Whitehawk Clinic site in July 2018 for:

"Demolition of Clinic building (D1) and erection of a 5 storey building over basement containing 38no. dwellings (C3), 18no parking spaces, cycle parking and associated landscaping." ref. BH2017/01665, as amended by BH2020/03619.

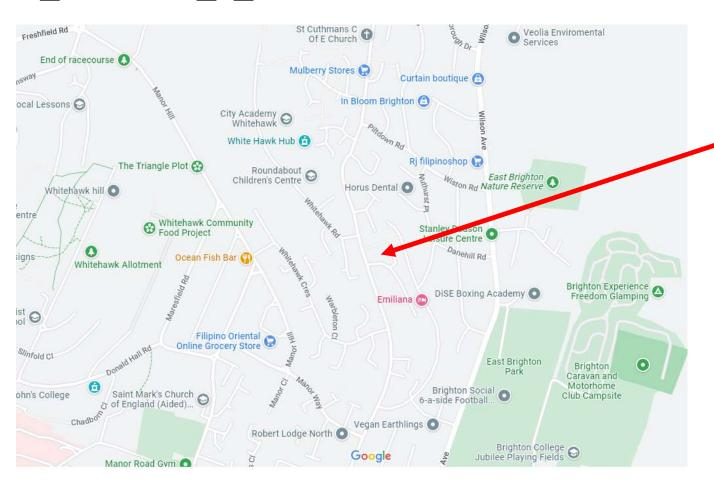
Subject to a s106 with Heads of Terms including:

"40% affordable housing (8 units for affordable rent and 7 properties for shared ownership sale, comprising 5x one-bedroom units, 7x two bedroom units and 3x three-bedroom units.)"

Applicant seeking to vary to provide all units as affordable rented, with Head of Terms to read:

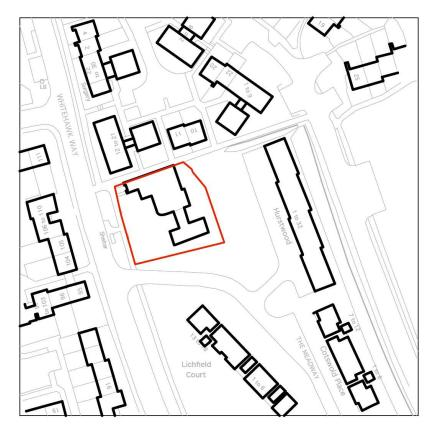
"40% affordable housing (15 units for affordable rent comprising 5x one-bedroom units, 7x two bedroom units and 3x three-bedroom units.)"

Map of application site



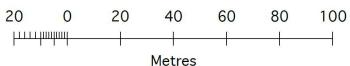


Existing Location Plan





LOCATION PLAN SCALE 1:1250





Aerial photo(s) of site





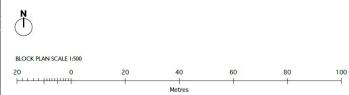
3D Aerial photo of site





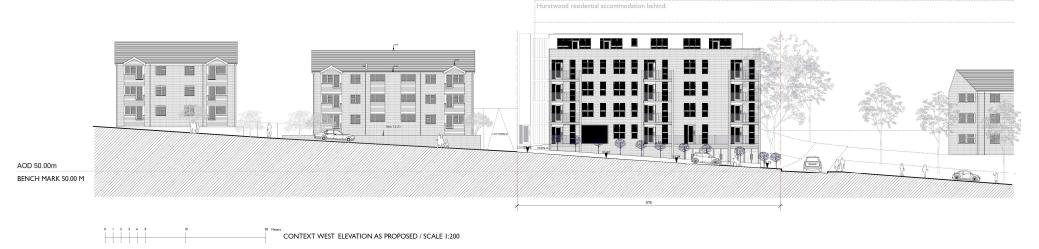
Existing Block Plan







Approved Contextual Front Elevation





Visualisation



View looking north east on the corner of Whitehawk Way and Meadway



Conclusion and Planning Balance

- Proposal would result in 15 affordable rented dwellings on site with no shared ownership;
- Would allow dwellings to be purchased by Council;
- Would accord with Policy CP20 of City Plan Part 1 relating to affordable housing.

Recommend: Deed of Variation Permitted